2018 Southern Wisconsin Floods

KATIE SOMMERS, MITIGATION SECTION SUPERVISOR
WISCONSIN EMERGENCY MANAGEMENT
ASFPM CHAPTER DIRECTOR – DISTRICT 2

Background

- ▶ 10-year anniversary of previous record-setting flood
- ▶ Recent flooding in the northern part of the state in June 2018
 - ▶ Disaster declaration DR-4383
 - ▶ Damages estimated at \$13 million in public facilities and infrastructure

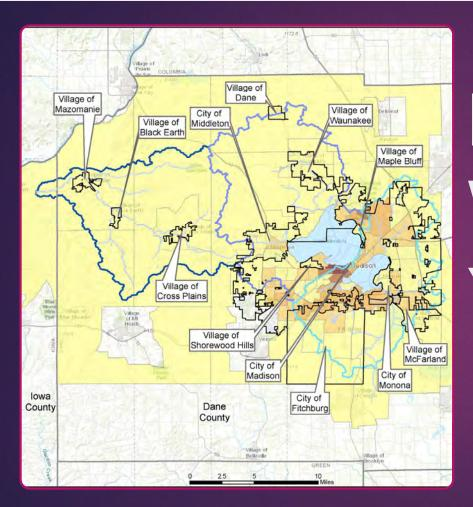


Event

- ➤ Starting Friday, August 17, multiple rounds of severe weather hit the southern part of the state
- Monday, August 20, extreme rainfall over western Dane County
- ► Tuesday, August 28, 19 tornadoes hit the state
- More heavy rains and flooding Labor Day weekend

Timeline August 20: 14" 500t. 14. rivors 40005 28. Noorb 50/06 August 17. storns begin Dane County Sept. 2.5. More 70in Highway 14 Closod downshoon Rivers crest One fotality 19 tomodoes breach

October 18: Federal Disaster Declaration DR-4402



Impacted Watershed: Yahara River



Mazomanie



Mazomanie



Black Earth



Middleton







Costco in Middleton



Pheasant Branch in Middleton



Madison



Madison



Monona

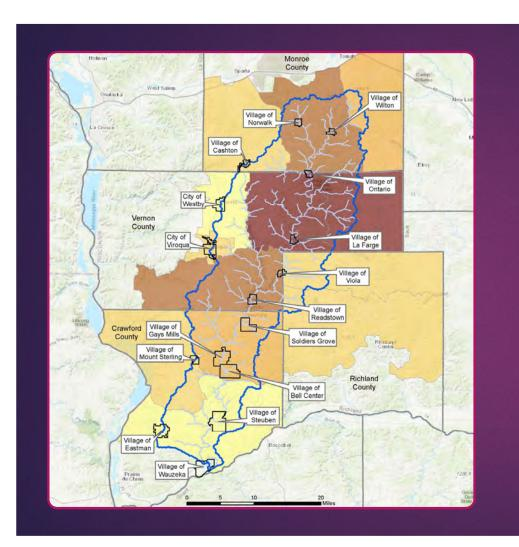




Home Damage Dane County



Home Damage Dane County



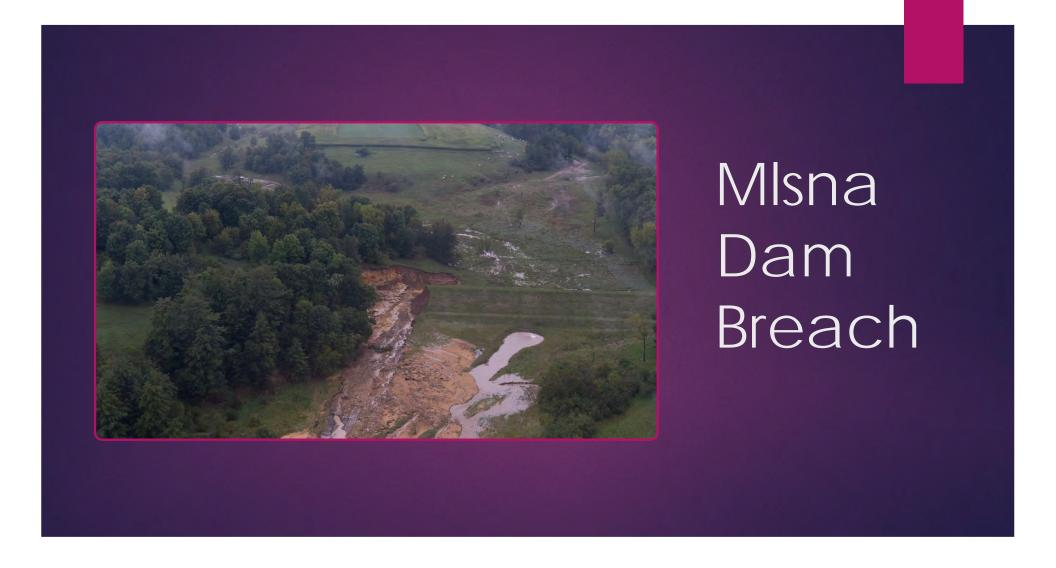
Impacted Watershed: Kickapoo River



Jersey Valley Dam Breach



Coon Valley





Mlsna Dam Breach



Mlsna Dam Breach

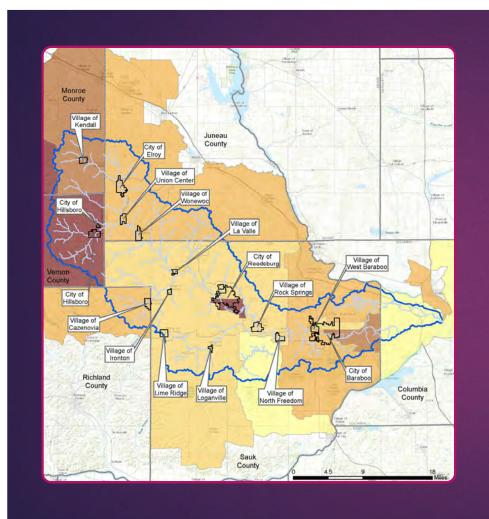


Mlsna Dam Breach





Gays Mills



Impacted Watershed: Baraboo River





La Valle





La Valle



Rock Springs



Rock Springs

Rock Springs





2018 Flood



Types of FEMA Disaster Assistance

Public Assistance

- For damaged public facilities/infrastructure
- ► FEMA pays 75%, state pays 12.5%, community pays 12.5%
- Can incorporate hazard mitigation activities

Individual Assistance

- Funds to homeowners
- Repair of housing, rental assistance, other assistance
- Maximum payout \$34,900
- Average payout \$4,000

Types of FEMA Disaster Assistance

Hazard Mitigation Grant Program

- ► Equivalent to 20% of Public and Individual Assistance funds
- ► FEMA pays 75%, state pays 12.5%, community pays 12.5%
- Grants to communities, not individuals
- Can fund mitigation for all-hazards
- State priority is acquisition and demolition of flood-prone structures
- Program moves very slowly

Disaster Assistance Process

Disaster event

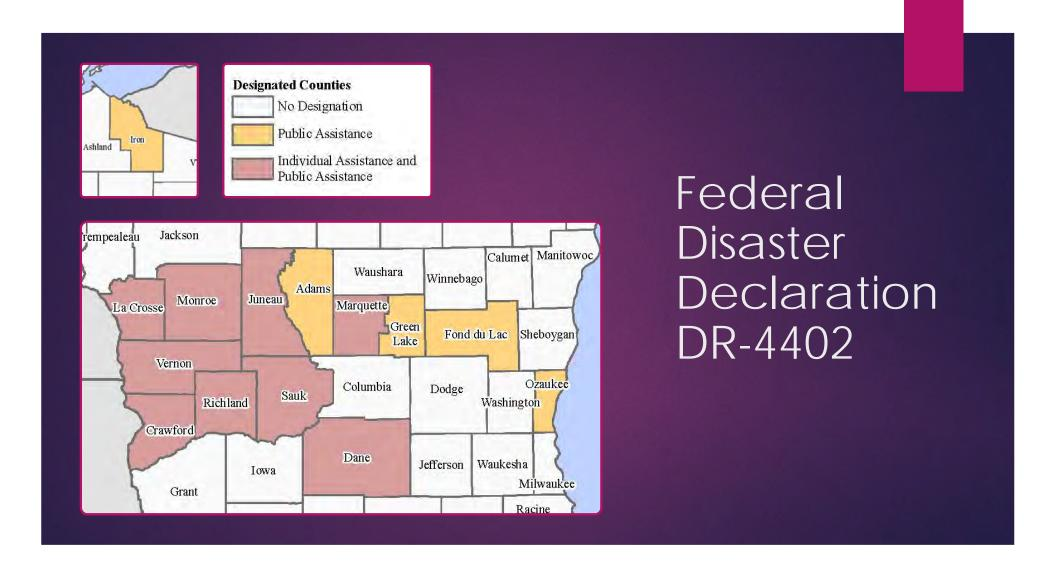
Preliminary Damage Assessment (PDA)

Request Federal Disaster Declaration

President declares disaster

Damage Estimates from PDA

- ► Individual Assistance: \$13 million
- ► Public Assistance: \$37 million
- ► Homes:
 - ▶ Destroyed = 22
 - ► Major damage (>50%) = 348
 - ► Minor damage (<50%) = 572
 - ► Affected = 353



It would have been worse...

Community	Project Type	Number of Structures
Elroy	Acquisition/Demolition	5 residential
Gays Mills	Acquisition/Demolition	27 residential, 3 commercial
Gays Mills	Elevation	1 residential
La Farge	Acquisition/Demolition	14 residential
Reedsburg	Acquisition/Demolition	18 residential, 2 commercial
Rock Springs	Acquisition/Demolition	18 residential, 1 commercial, 1 vacant
Soldiers Grove	Acquisition/Demolition	1 residential
Soldiers Grove	Elevation	4 commercial

Role of Floodplain Manager

- ▶ Before disaster
 - Building/zoning code development including floodplain ordinance
 - Proper permitting; enforcing building/zoning codes including floodplain ordinance
 - ► NFIP compliance
 - Promote flood insurance
 - Participate in hazard mitigation planning process

Role of Floodplain Manager

- After disaster
 - ► Substantial damage determinations
 - Strengthen existing building/zoning codes including floodplain ordinance
 - Proper permitting; enforcing building/zoning codes including floodplain ordinance
 - ► NFIP compliance
 - Promote flood insurance
 - Look for mitigation opportunities

