

For more information contact:

Andrew Beckett – <u>andrew.beckett@widma.gov</u> – (608) 242-3211 Katie Rousonelos – <u>katie.rousonelos@widma.gov</u> – (608) 242-3239

# Wisconsin Tornado and Severe Weather Awareness Week is April 17-21 Statewide Tornado Drill April 20

#### For Immediate Release

April 10, 2023

MADISON, Wis. – Spring has returned to Wisconsin and so has an increased risk of severe weather. To encourage everyone to be prepared for tornadoes, thunderstorms and flooding, Gov. Tony Evers has declared April 17-21 Tornado and Severe Weather Awareness Week in Wisconsin, along with statewide tornado drills on April 20.

"Wisconsin has already had 13 tornadoes touch down in the state this spring, showing just how important it is to be prepared for severe storms," said Wisconsin Emergency Management Administrator Greg Engle. "WEM's ReadyWisconsin campaign asks that everyone take just a few moments to make sure their emergency plans are updated and that everyone in their home knows what to do when a weather warning is issued."

Wisconsin averages 23 tornadoes annually. In 2022, the National Weather Service (NWS) confirmed 28 tornadoes touched down in the state, damaging homes, trees, and power lines. Tornadoes and severe storms can develop quickly, so know what to do and where to seek shelter.

To stay safe during severe weather, ReadyWisconsin encourages people to do the following:

- Create an emergency plan and practice it.
- Know where designated shelters are located at home, work, and school, and be ready to go there when a tornado warning is issued.
- Have multiple ways to receive alerts about approaching severe weather. Outdoor warning sirens, NOAA Weather Radios, local media, and smart phone apps are all important tools. Don't rely on any single source for important life-saving information.
- If you have a mobile device, make sure it is enabled to receive Wireless Emergency Alerts (WEA). On many devices, that option is available in the settings menu. Find out more about WEA at https://readywisconsin.wi.gov/be-informed/be-alert/.
- Stay weather aware by checking the daily forecast for your area.
- Create an emergency kit for your home. Find tips for making a kit at <a href="https://readywisconsin.wi.gov">https://readywisconsin.wi.gov</a>.

Wisconsin's annual statewide tornado drills will take place on April 20, 2023 at 1:45 p.m. and 6:45 p.m., offering an opportunity to practice your tornado sheltering plans. Schools, businesses, and homes are encouraged to practice going to their nearest tornado shelter during the drills, as if there were an actual tornado warning in effect.

During the drill times, Wisconsin's NWS offices will conduct NOAA Weather Radio tests that can be heard if you are actively listening to those devices or have one programmed to activate on test alerts. Many communities may also choose to test their outdoor warning sirens during drill times. Check with local emergency management offices for information on siren testing schedules.

If there is a threat of severe weather in Wisconsin on April 20, the statewide drills will be postponed until Friday, April 21. The drills will go on in all other conditions, including non-severe weather (clouds, rain, dark sky, scattered thunderstorms, etc.). If severe weather is also expected on Friday, the drills will be cancelled.

Notification of the drill status will be posted at http://readywisconsin.wi.gov by 10 a.m. on the morning of April 20.

For more tips on severe weather preparedness and advice on creating your own emergency plan, visit <a href="https://readywisconsin.wi.gov">https://readywisconsin.wi.gov</a>. You can also follow ReadyWisconsin on Facebook (<a href="https://facebook.com/ReadyWisconsin">https://facebook.com/ReadyWisconsin</a>), Twitter (<a href="https://twitter.com/ReadyWisconsin">https://instagram.com/ReadyWisconsin</a>) for tips on emergency preparedness throughout the year!

###

# **Severe Weather Watches and Warnings**

When conditions are favorable for severe weather to develop, the National Weather Service (NWS) will issue a WATCH. When a Watch is issued, make sure you have a source of weather information in the event storms begin to form.

When severe weather has formed, NWS meteorologists will issue a WARNING to immediately alert the public and to advise them to seek appropriate shelter. A warning indicates there is an imminent danger to life and property to those in the path of the storm.

Watches and Warnings are relayed to local radio and television stations and are broadcast on NOAA Weather Radios. Public safety officials also receive warnings and can activate local warning systems, like outdoor sirens, to alert communities. You may also receive warning information on mobile devices.

**Tornado Watch:** Severe thunderstorms with tornadoes are possible in your area. Remain alert for approaching storms. Be prepared to move to safety if a **warning** is issued. Know what counties are in the watch area by listening to NOAA Weather Radio All Hazards or local radio/television stations.

<u>Severe Thunderstorm Watch:</u> Thunderstorms with large hail and damaging winds are possible. Be prepared to move to safety if a **warning** is issued.

**Tornado Warning:** A tornado has been sighted or indicated by weather radar. Move to a place of safety now.

**Severe Thunderstorm Warning:** A thunderstorm with large hail or damaging winds has been reported or indicated by weather radar.

# **Tornado Safety Before the Storm**

Being ready for severe weather starts before there are even storms in the forecast. Make sure you are taking several precautions at home, work, and school to ensure everyone remains safe when severe weather threatens.

- Develop a plan for you and your family for home, work, school and outdoors.
- Know the safest shelter areas in multiple locations and regularly practice your plan.
- Keep a disaster supply kit in your home including water, food that won't spoil and needs no heat to serve, first-aid kit, NOAA Weather Radio (also known as an emergency weather radio), a flashlight and special items for children, pets and elderly family members.
- Make sure you have multiple ways to receive weather information. A NOAA Weather Radio, access to local TV, and smart phone apps can keep you informed when severe weather threatens.
- If you have a smart phone, make sure your device is enabled to receive Wireless Emergency Alerts (WEA). These life-saving messages can provide critical early warnings about approaching dangerous weather conditions.

# **Tornado Safety During the Storm**

Whether at home, work, or school, it's important to have a plan in place for what to do when severe weather is approaching.

- In a home or building, move to a pre-designated shelter, such as a basement, and get under a sturdy table or the stairs. A specially constructed "safe room" within a building offers the best protection.
- If a basement is not available, move to a small interior room on the lowest floor and cover yourself with anything close at hand: towels, blankets, pillows. If possible, get under a sturdy table, desk, or counter. Put as many walls as possible between you and the storm. Stay away from windows.
- If caught outdoors, seek shelter in a sturdy building. If you cannot quickly walk to shelter, get into a vehicle, buckle your seatbelt and drive to the closest sturdy shelter. If flying debris occurs while you are driving, pull over and park. Now you have two options as a last resort:
  - o Stay in the vehicle with the seatbelt on and place your head below the windows.
  - o If you can safely get noticeably lower than the roadway, exit the vehicle and lie in that area, covering your head with your hands. Do not seek shelter under an overpass.
- Mobile homes, even if tied down, offer little protection from tornadoes. You should leave a mobile home and go to the designated storm shelter or the lowest floor of a sturdy nearby building.

# **Lightning Safety Tips**

Lightning can be a major safety concern during storms. Know the risks and how to protect yourself from lightning strikes.

- All thunderstorms produce lightning and are dangerous. Since 2006, lightning has killed an average of 28 people in the U.S. each year. During that time period, it also has killed ten people and injured at least 41 in Wisconsin.
- Lightning often strikes outside the area of heavy rain and may strike as far as 10 miles from any rainfall.
- If you hear thunder, you are in danger! Anytime thunder is heard, the storm is close enough to pose an immediate threat to your location.
- Have a lightning safety plan. Designate a safe location before the event starts. Have specific guidelines for suspending the activity so that everyone has time to reach safety.
- Prior to a practice or outdoor event, check the latest forecast. If thunderstorms are expected, consider postponing activities early to avoid being caught in a dangerous situation.
- If you hear thunder, suspend your activity immediately and instruct everyone to get to a safe place. Substantial buildings provide the best protection. Avoid sheds, open shelters, dugouts, bleachers, and grandstands. If a sturdy building is not nearby, a hard-topped metal vehicle with windows closed will offer good protection. Do not crouch or lie down—continue moving to a place of shelter.
- If boating or swimming, get to land and find shelter.
- Do not resume activities until 30 minutes have passed since the last thunder was heard.

# **Flooding Safety Tips**

Flooding is one of Wisconsin's most common natural disasters, causing millions of dollars in property damage each year. Know the facts and keep yourself safe when floodwaters rise!

- There were 106 deaths nationwide in 2022 due to flooding. There were three deaths in Wisconsin last year.
- Many floods occur along streams and rivers. You can determine your risk by knowing your proximity to the water and looking at flood plain maps.
- Urban areas have a risk for flash floods due to increased runoff from buildings, roads, and parking lots. Low spots, such as underpasses and basements, can be extremely dangerous.
- Dam failures have played a deadly role in the history of flash flooding. Be aware of dams upstream from your location. Earthen dams and associated embankments are more easily compromised by heavy rainfall.
- When camping or hiking near a stream or river, listen to the latest weather forecasts and keep away from the water if thunderstorms are expected. If a warning is issued or flooding is observed, move to higher ground.
- Do not attempt to walk or drive through a flooded roadway or intersection. Damage to the roadway may not be visible. Just six inches of fast-flowing water can knock an adult off their feet. Most small vehicles can be moved by just 12 inches of water and 18-24 inches can float larger SUVs, vans, and trucks. Turn around, don't drown!
- During times of heavy rain, those near areas with steep terrain should watch for rock or mudslides.

# Stay informed with an All-Hazards NOAA Weather Radio

Many people believe outdoor sirens will notify them when a tornado is approaching, however those devices are only designed to be heard by people who are outside. Make sure you have a way to receive notifications inside your home, school, or office by getting a NOAA Weather Radio. These devices act like a "smoke alarm" for severe weather!

- NOAA Weather Radio (NWR) is a public warning system that broadcasts forecasts, warnings, and emergency information 24 hours a day.
- Radio receivers can quietly monitor these broadcasts and will alert when important and life-threatening messages are issued for your area.
- "All Hazards" messages include:
  - o Natural disasters (e.g., tornado, floods, blizzards)
  - Accidents, such as chemical release, train derailments, nuclear power emergencies)
  - Terrorist Attacks
- During an emergency, seconds count! These radios are a valuable alerting device, easy to use, and can also be used to check on everyday weather, including wind chill information during the winter. If your school doesn't have a weather radio, make sure to purchase one before severe weather season starts.
- Place weather radios in areas that are constantly monitored (e.g., school office, principal's office). Remember those occasions when the school is used for activities outside normal hours and make sure the radio can be monitored during those times.
- Weather radios are tested weekly. Make sure yours works!

NOAA Weather Radio Home Page - <a href="www.weather.gov/nwr">www.weather.gov/nwr</a>
NWR coverage in Wisconsin - <a href="www.weather.gov/mkx/nwr">www.weather.gov/mkx/nwr</a>
Educational Communications Board map - <a href="https://ecb.org/NOAA.html">https://ecb.org/NOAA.html</a>

### **Wireless Emergency Alerts**

Wireless Emergency Alerts (WEA) are weather and non-weather messages sent directly to cell phones in areas affected by an emergency. You can ensure these alerts are enabled on your device by checking under the "notifications" section of the settings menu on most smart devices.

These short messages may look like text messages, but they are broadcast to all phones within range of cell towers in the alerted area. The alerts will tell you the type of warning, the affected area, and the duration of the event. Weather alerts sent as a WEA in Wisconsin include Tornado Warnings and Flash Flood Warnings.

For more information on WEAs and a list of participating carriers, visit FEMA's Wireless Emergency Alert web site: <a href="http://fema.gov/wireless-emergency-alerts">http://fema.gov/wireless-emergency-alerts</a>.

# For more information

Check out these web sites for more safety tips, the latest weather forecast, and other weather awareness information.

#### **NOAA National Weather Service**

https://weather.gov

Click on your part of the state for local weather information. Wisconsin has five NWS offices that cover different regions of the state. Find the NWS on Facebook and Twitter by searching for your local office name.

#### **ReadyWisconsin**

Web - https://readywisconsin.wi.gov

Facebook - <a href="http://www.facebook.com/ReadyWisconsin">http://www.facebook.com/ReadyWisconsin</a>
Twitter - <a href="https://www.twitter.com/ReadyWisconsin">https://www.twitter.com/ReadyWisconsin</a>

Instagram - <a href="http://www.instagram.com/ReadyWisconsin">http://www.instagram.com/ReadyWisconsin</a>

#### **STEP (Student Tools for Emergency Planning)**

https://readywisconsin.wi.gov/STEP

#### **Wisconsin Emergency Management**

https://wem.wi.gov

#### For Kids: Be a Force of Nature!

http://weather.gov/grb/prep

#### **Tornado Preparedness Plan for Schools**

https://www.weather.gov/arx/schoolprep

#### **FEMA for Kids**

https://www.ready.gov/kids

#### **Wisconsin Tornado Weather Facts**

- There were 28 tornadoes in Wisconsin in 2022, which is above average. In the last 15 years we've had as many as 62 tornadoes and as few as 4.
- The peak tornado season in Wisconsin is April to August, but they can occur any time of year, like the 10 tornadoes that touched down on December 15, 2022. February is the only month without a reported tornado in Wisconsin.
- Tornadoes can occur any time during the day or night, but are most frequent between 4 p.m. and 9 p.m.
- About 80% of tornadoes that hit Wisconsin are relatively weak, with winds under 110 mph. Only 1% are violent with winds over 165 mph.

# Other Weather Awareness Dates in Wisconsin

NOAA Weather Radio Awareness Day May 3, 2023

Heat Awareness Day June 7, 2023

Lightning Safety Awareness Day June 20, 2023

Winter Weather Awareness Week Nov.13-17, 2023

#### Wisconsin Tornadoes 2022 Date Mag County Location Length Width Death/Inj 1 Dunkirk 1 6.01 mi 50 yd 3/5 Dane 0/0 Croix Falls 2 5/9 Polk 0 0.74 mi 50 yd 0/0 3 5/9 Pepin Stockholm 0 1.24 mi 25 yd 0/0 4 5/9 Dunn Knapp 0 0.73 mi 50 yd 0/0 **Cedar Falls** 50 yd 0/0 5 5/9 Dunn 1 9.30 mi 6 5/19 Monroe Sparta 0 0.28 mi 60 yd 0/0 0 0/0 7 5/25 Rock Beloit 3.49 mi 50 vd Monroe/ Juneau 8 6/15 Wyeville 2 22.5 mi 200 yd 0/0 9 6/15 Vernon La Farge 1 6.40 mi 200 vd 0/0 10 6/15 Juneau Mauston 1 8.37 mi 150 yd 0/0 11 Shawano Wittenberg 1 9.50 mi 125 yd 0/0 6/15 12 Waushara W. Bloomfield 100 yd 6/15 1 4.81 mi 0/0 13 6/15 Shawano Bowler 1 0.58 mi 50 yd 0/0 14 3.14 mi 120 yd 0/0 6/15 Waupaca Manawa 1 6/15 Outag./Shawano 1 8.23 mi 80 yd 0/0 15 Navarino 16 6/15 Outagamie Seymour 1 9.37 mi 300 yd 0/0 17 6/15 Marinette **Caldron Falls** 2 1.90 mi 375 yd 0/0 1 18 6/15 Marinette Middle Inlet 6.60 mi 200 yd 0/0 19 6/15 Marinette 1 8.56 mi 120 yd 0/0 Amberg 20 6/15 Marinette Pembine 1 0.65 mi 115 yd 0/0 21 7/23 La Crosse Medary 0 2.49 mi 40 yd 0/0 0/0 22 10/12 Jefferson Watertown 0 0.48 mi 25 yd 23 10/12 Jefferson Johnson Creek 0 25 yd 0/0 0.44 mi 10/12 24 Jefferson Sullivan 0 0.79 mi 25 yd 0/0 25 10/12 Waukesha Nashotah 0 0.62 mi 50 yd 0/0 26 Milwaukee West Allis 10/12 0 3.19 mi 40 yd 0/0 27 10/12 Walworth Lake Geneva 0 2.44 mi 40 yd 0/0

Burlington

28

10/12

Racine

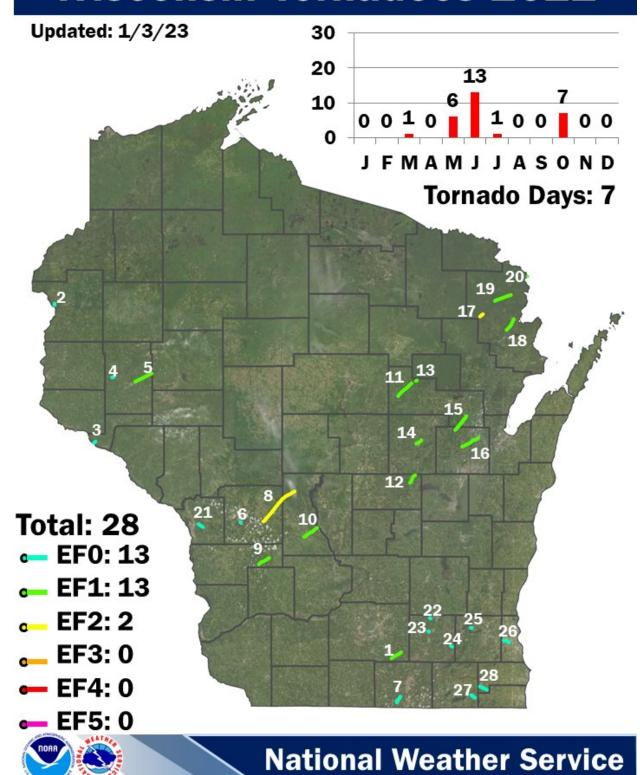
4.00 mi

25 yd

0/0

0

# **Wisconsin Tornadoes 2022**

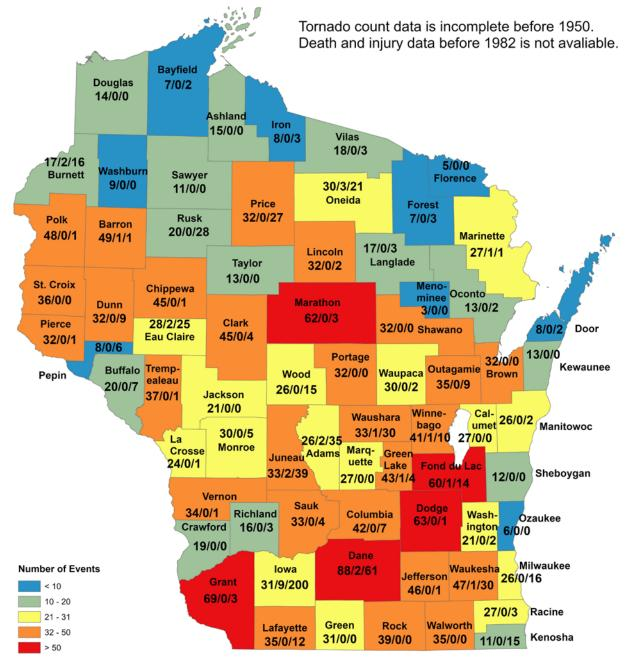




# Wisconsin Tornado Events



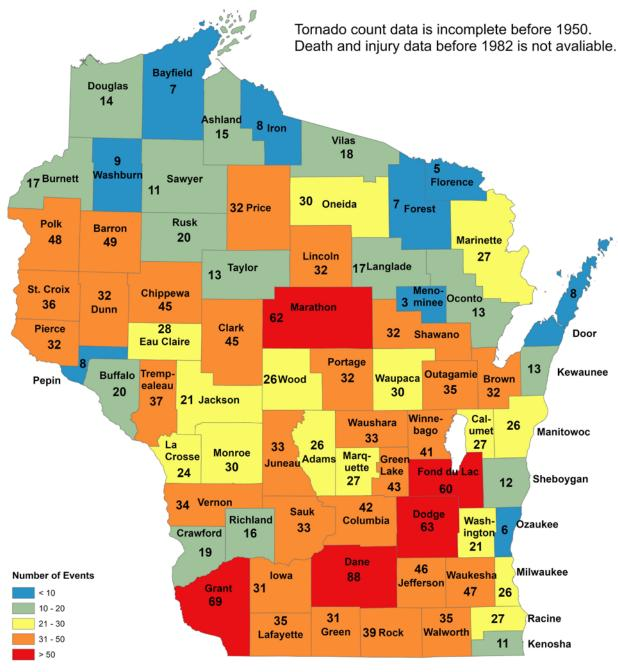
1844 - 2022 # Events / # Deaths / # Injuries





# Wisconsin Tornado Events 1844 - 2022



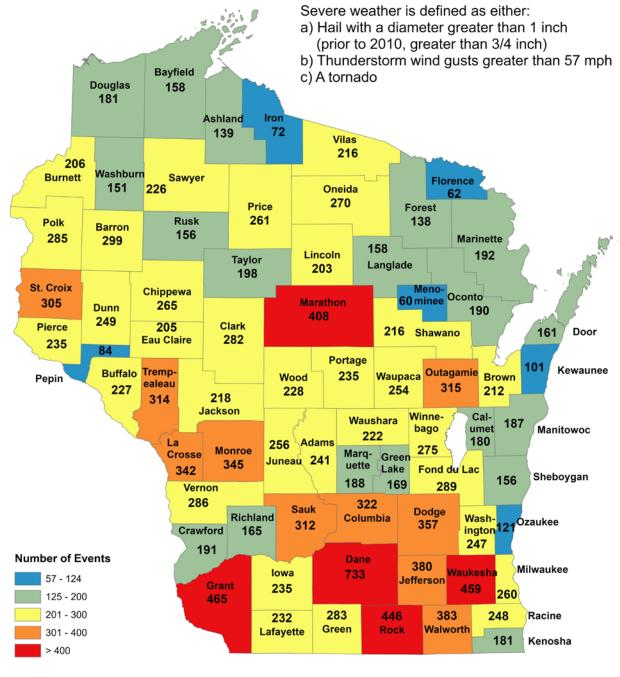




# **Wisconsin Total Severe Weather Events**



1844 - 2022





# Wisconsin Severe Thunderstorm Wind Events



1844 - 2022 # Events / # Deaths / # Injuries

